

Quantifying spatiotemporal variability of water source contributions to coastal urban canal networks

Background

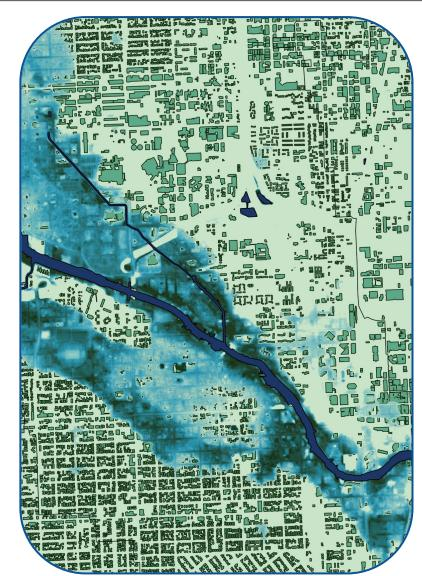


Figure 1. 1-6 foot sea level rise projections in downtown Miami, FL through year 2100

Shifts in rainfall and tidal patterns due to climate change drastically alter the timing and source of water contributions to coastal river networks.¹ Increased frequency and magnitude of high tides and pluvial flood events further exacerbate the variability of water quantity and quality supplied to coastal waterways which, in turn, affect proper ecosystem functioning. While water sources are expected to change in response to tides and rainfall, few have quantified the proportion of water source contributions across sub-hourly, daily, and seasonal time scales.^{1,2}

Our research objectives were to:

- Quantify spatial and temporal differences in water quality parameters across three coastal urban canal networks
- Differentiate water source contributions across tidal amplitude and seasonal wet-dry season

Research Questions

- **1.** Can isotopic, organic, and chemical tracers be used to identify water source contributions to coastal urban canals?
- **2.** How do water source contributions vary with seasonal rainfall or tidal amplitude in mixed-use urban watersheds?

Study Location

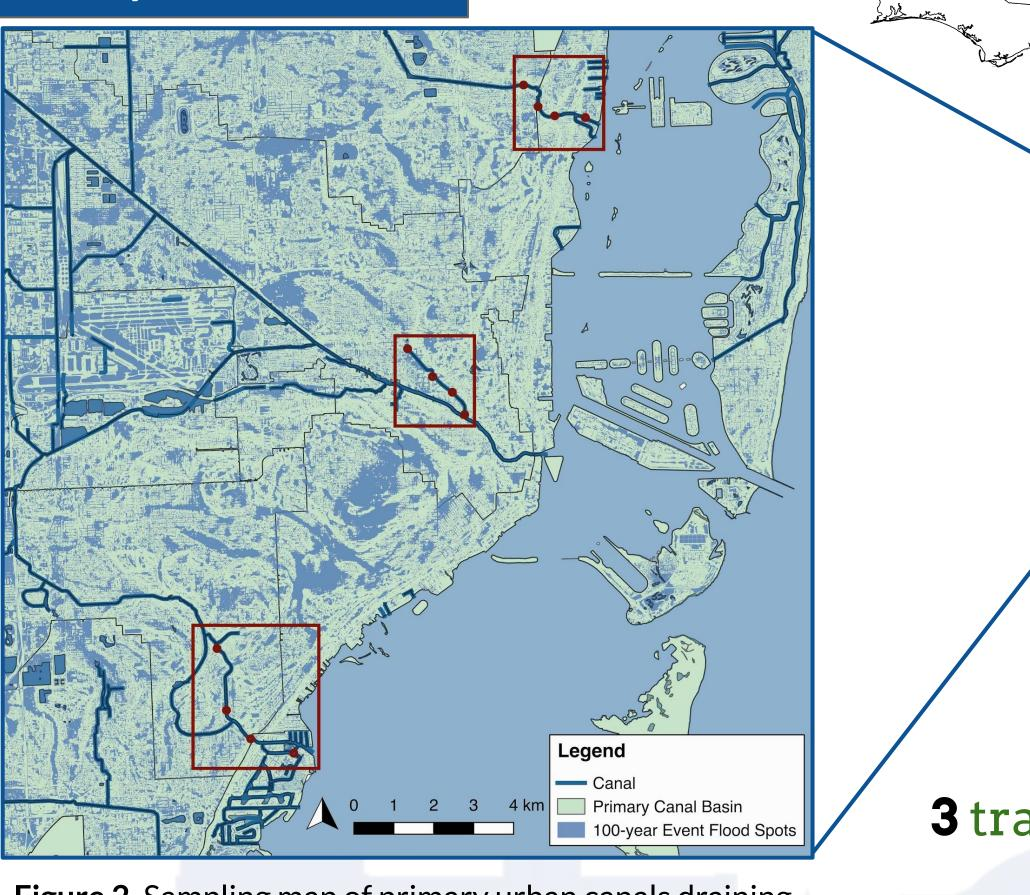
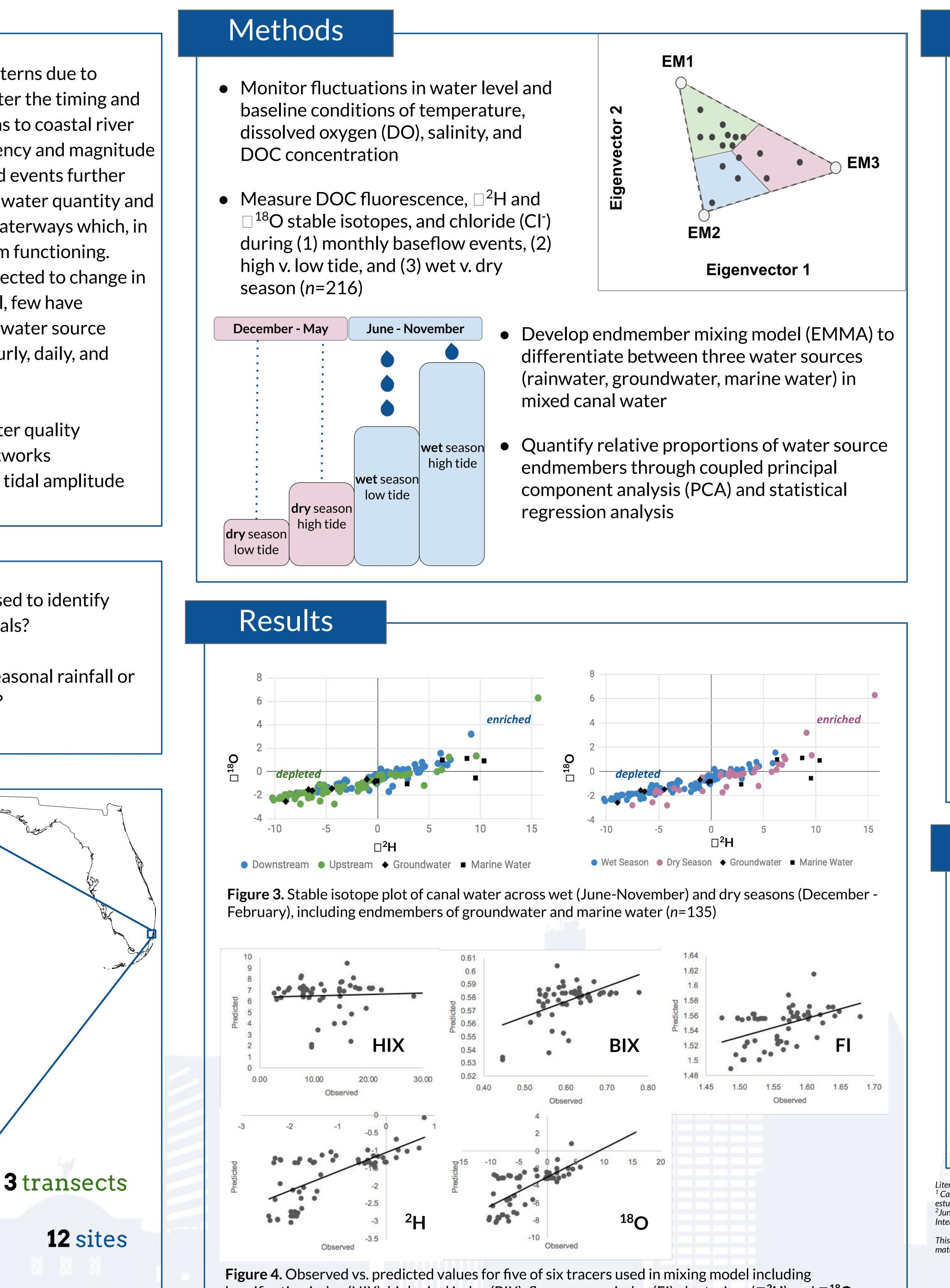
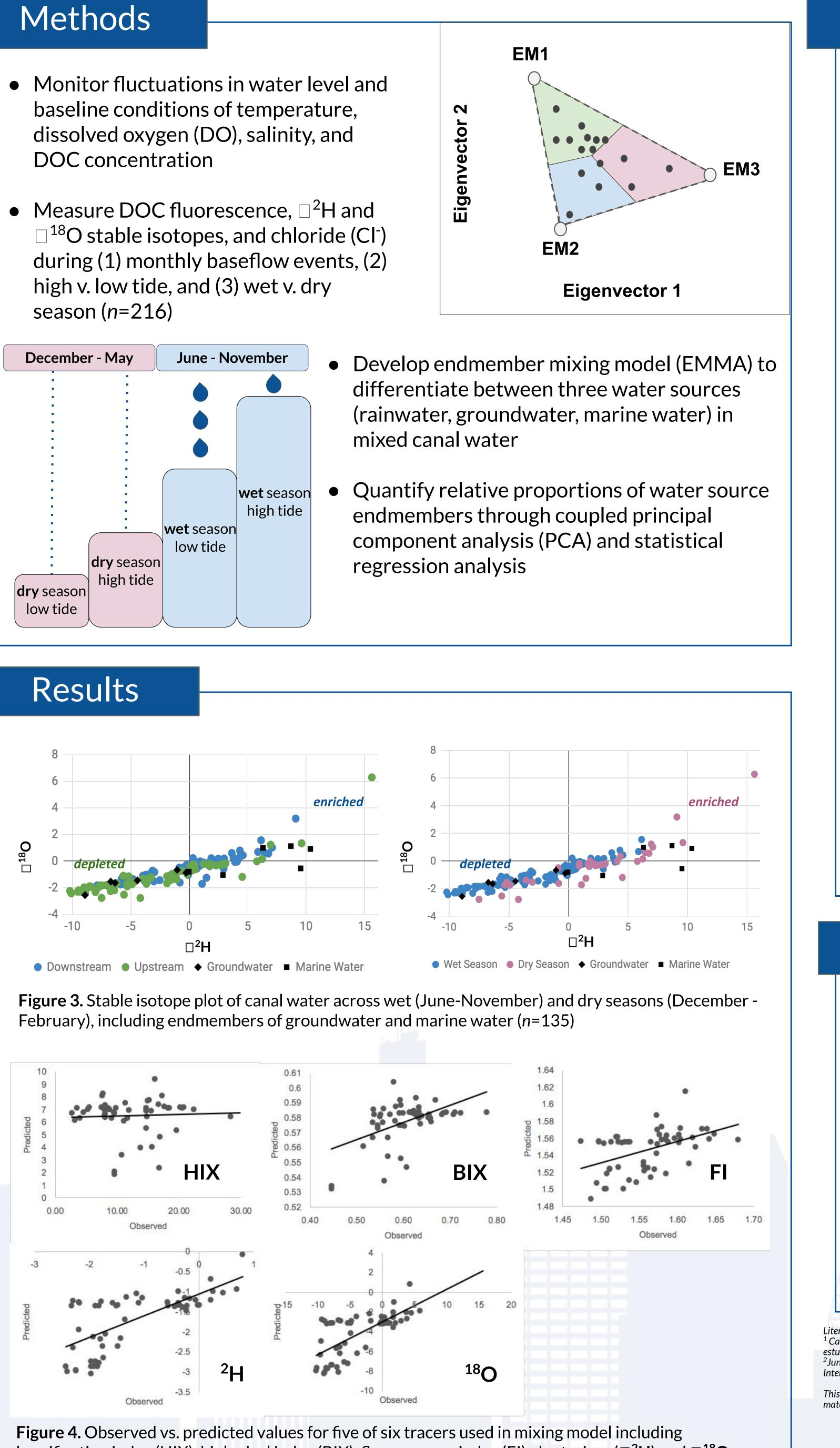
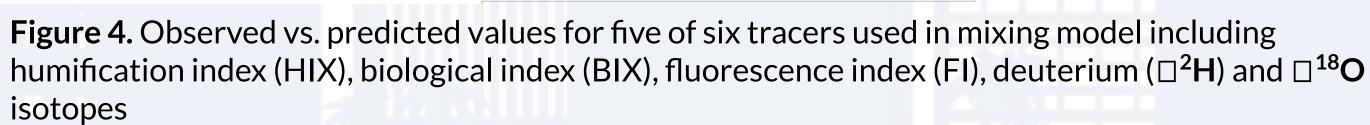


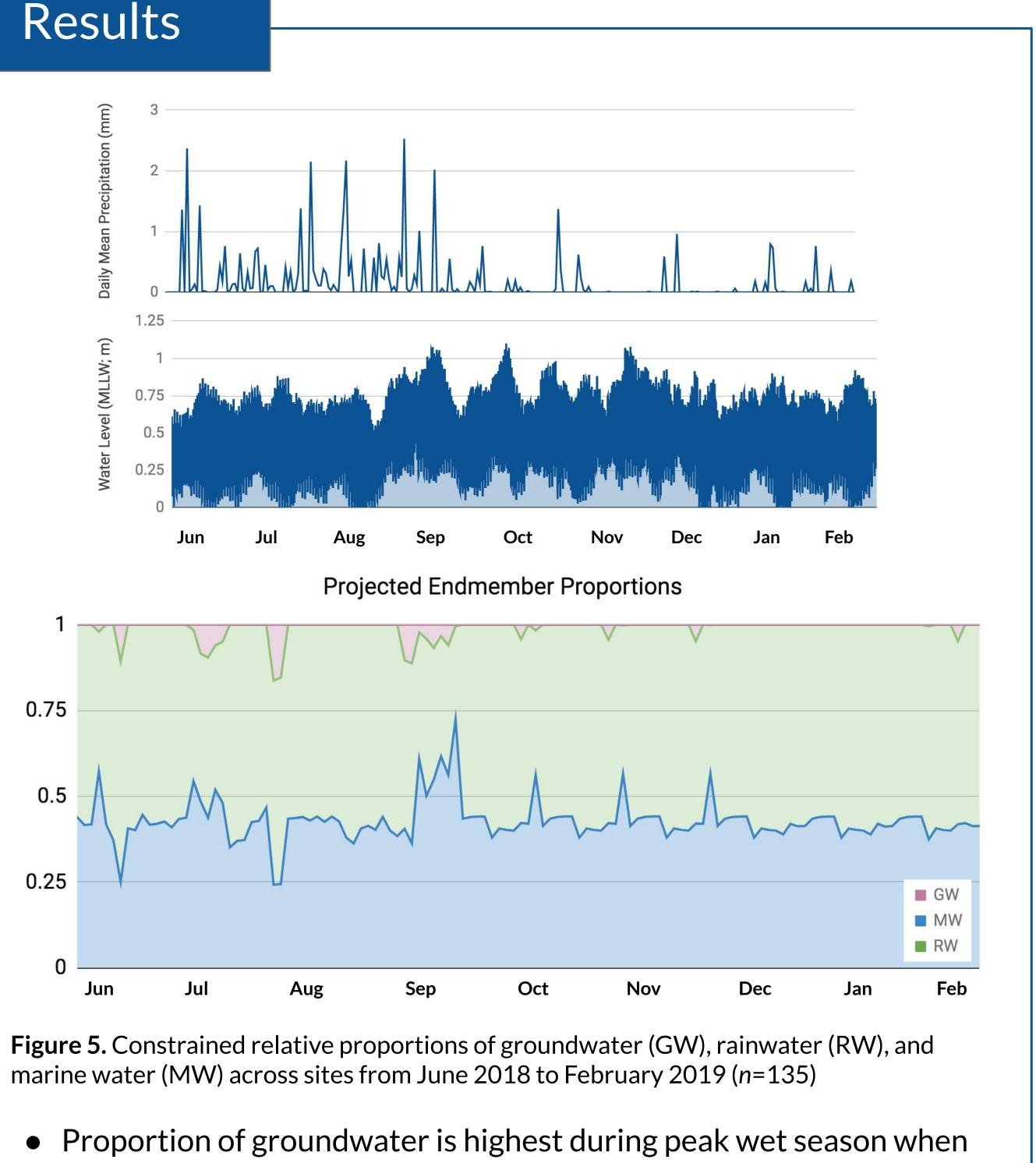
Figure 2. Sampling map of primary urban canals draining three stormwater basins in Coral Gables (CG), Wagner Creek (WC), and Little River (LR). Four locations in each canal are sampled monthly during low-high tide and across wet-dry season

Matthew A. Smith¹, John S. Kominoski¹, Evelyn E. Gaiser¹, Tiffany G. Troxler¹, Rene M. Price² ¹Department of Biological Sciences & Institute of Water and Environment, Florida International University, Miami, FL 33199 USA ²Department of Earth and Environment & Institute of Water and Environment, Florida International University, Miami, FL 33199 USA









- tidal amplitude and total runoff are strongest
- Baseline water contributions mimic site-specific tidal ranges

Conclusions

- influence

- urban waterways

¹ Caffrey, J.M., Chapin, T.P., Jannasch, H.W., and Haskins, J.C. (2007) High nutrient pulses, tidal mixing and biological response in a small California ²Junk, W., Bayley, P.B., and Sparks, R.E. (1989) The flood pulse concept in river-floodplain systems. Pages 110-127 in Dodge, ed., Proceedings of the ions, findings and conclusions expressed in th This research was supported by the National Science Foundation (Grant No. 1444755). material are those of the authors and do not necessarily reflect the views of the National Science Foundation







and Environment

• Application of mixing model to predict tracer concentrations and water source is supported by seasonal changes in rainfall and tidal • Greatest change in tracer concentrations following extreme events • Sub-hourly sampling during extreme runoff events is required to confirm signature of terrestrial (organic) tracers in stormwater • This information will support site-specific water management aimed at controlling freshwater delivery and saltwater intrusion into





